135 Lake Street South, Kirkland, Washington 98033

Original Sheet No. 1	Original Sheet No. 1
----------------------	----------------------

### SCHEDULE NO. AB BASE RATE AREA & EXCHANGE AREA MAPS

#### LIST OF EFFECTIVE SHEETS

Sheets 1 through 43 of this schedule are effective as of the date shown on each sheet.

Number of		Number of		Number of
Revision	<u>Sheet</u>	<u>Revision</u>	<u>Sheet</u>	<u>Revision</u>
Original	21	Original	41	Original
Original	22	Original	42	Original
Original	23	Original	43	Original
Original	24	Original		-
Original	25	Original		
Original	26	Original		
Original	27	Original		
Original	28	Original		
Original	29	Original		
Original	30	Original		
Original	31	Original		
Original	32	Original		
Original	33	Original		
Original	34	Original		
Original	35	Original		
Original	36	Original		
Original	37	Original		
Original	38	Original		
Original	39	Original		
Original	40	Original		
	Revision Original	RevisionSheetOriginal21Original22Original23Original24Original25Original26Original27Original28Original29Original30Original31Original32Original32Original33Original34Original35Original36Original37Original38Original39	RevisionSheetRevisionOriginal21OriginalOriginal22OriginalOriginal23OriginalOriginal24OriginalOriginal25OriginalOriginal26OriginalOriginal27OriginalOriginal28OriginalOriginal29OriginalOriginal30OriginalOriginal31OriginalOriginal31OriginalOriginal32OriginalOriginal33OriginalOriginal34OriginalOriginal35OriginalOriginal36OriginalOriginal37OriginalOriginal38OriginalOriginal39Original	RevisionSheetRevisionSheetOriginal21Original41Original22Original42Original23Original43Original24Original43Original25OriginalOriginalOriginal26OriginalOriginalOriginal28OriginalOriginalOriginal29OriginalOriginal30OriginalOriginal31OriginalOriginal32OriginalOriginal33OriginalOriginal34OriginalOriginal35OriginalOriginal36OriginalOriginal37OriginalOriginal38OriginalOriginal38OriginalOriginal39Original

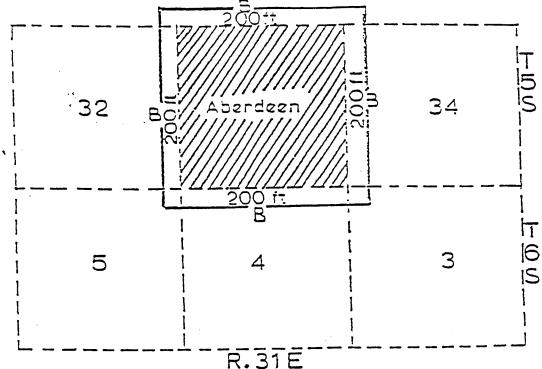
### SCHEDULE NO. AB BASE RATE AREA & EXCHANGE AREA MAPS

Revision Number	Sheet <u>Number</u>	<u>Title</u>	
Original	4	Aberdeen	Base Rate Area
Original	5	Carey	Exchange Area
Original	6	·	Base Rate Area
Original	7		Exchange Area
Original	8	Cascade	Base Rate Area
Original	9		Exchange Area
Original	10	Donnelly	Base Rate Area
Original	11		Exchange Area
Original	12	Elk City	Base Rate Area
Original	13		Exchange Area
Original	14	Fairfield	Base Rate Area
Original	15		Exchange Area
Original	16	Garden Valley	Base Rate Area
Original	17		Exchange Area
Original	18	Homedale	Base Rate Area
Original	19		Exchange Area
Original	20	Horseshoe	Base Rate Area
Original	21		Exchange Area
Original	22	Marsing	Base Rate Area
Original	23		Exchange Area
Original	24	McCall	Base Rate Area
Original	25		Exchange Area
Original	26		Exchange Area
Original	27	New Meadows	Base Rate Area
Original	28		Exchange Area
Original	29	Parma	Base Rate Area
Original	30		Exchange Area
Original	31	Riggins	Base Rate Area
Original	32		Exchange Area

# SCHEDULE NO. AB BASE RATE AREA & EXCHANGE AREA MAPS

Revision <u>Numbe</u> r	Sheet <u>Number</u>	<u>Title</u>	
Original	33	Jordan Valley	(South Mountain DA) * Exchange Area
		Springfield	
Original	34	-pg	Base Rate Area
Original	35		Exchange Area
Original	36		Exchange Area
_		Sweet	-
Original	37		Base Rate Area - Ola
Original	38		Base Rate Area - Sweet
Original	39		Exchange Area
-		White Bird	_
Original	40		Base Rate Area
Original	41		Exchange Area
		Wilder	
Original	42		Base Rate Area
Original	43		Exchange Area

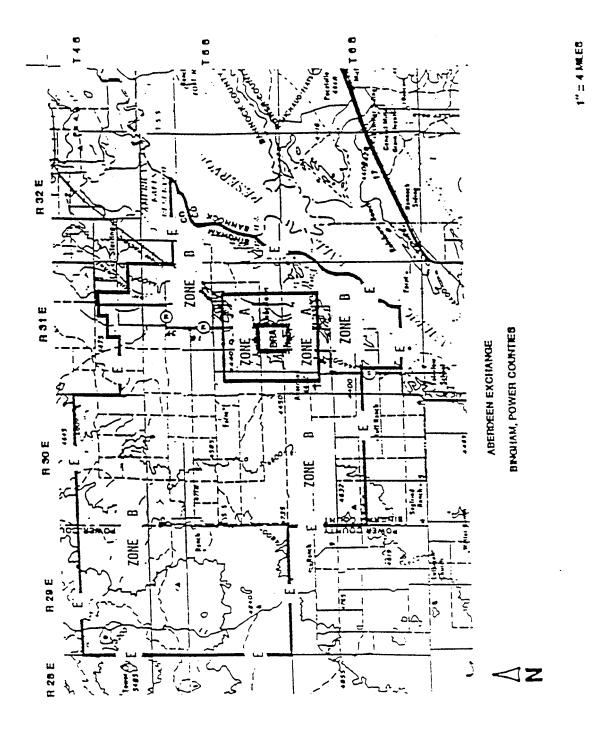
#### SCHEDULE NO. AB ABERDEEN BASE RATE AREA MAP



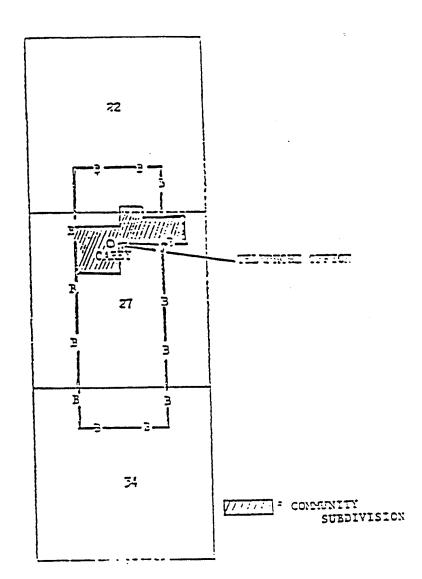
Base trate area shall include all property within the boundary of the Aberdeen city limits. All of section 33 township 5 south range 31 East & any dwelling or business establishment within a distance of 200 feet adjacent thereto.

2 in = 1 mi

### SCHEDULE NO. AB ABERDEEN EXCHANGE AREA MAP



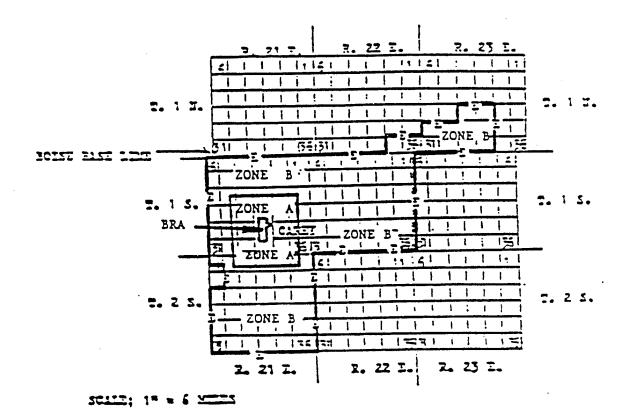
# SCHEDULE NO. AB CAREY BASE RATE AREA MAP



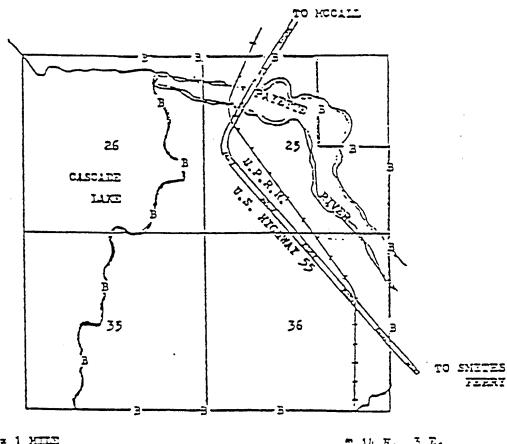
T. 1 S., R. 21.22

SCALE: 2in. = 1 mile

### SCHEDULE NO. AB CAREY EXCHANGE AREA MAP



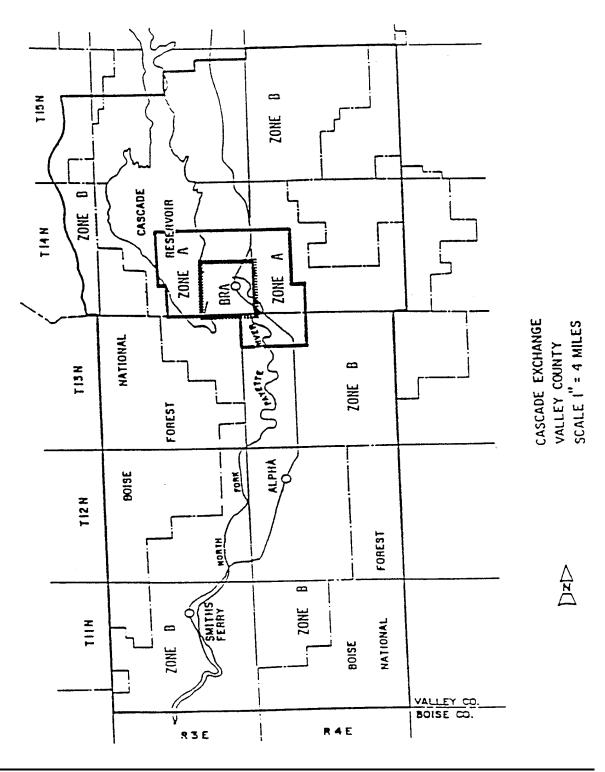
### SCHEDULE NO. AB CASCADE BASE RATE AREA MAP



SCALE: 27x 1 HIE

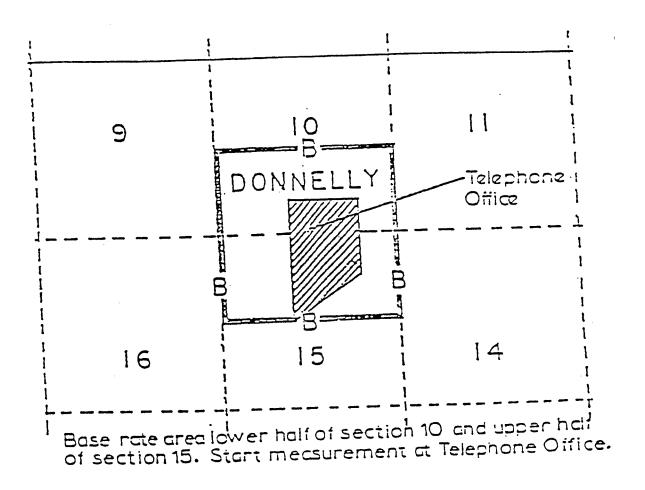
2.14 R., 3 E.

### SCHEDULE NO. AB CASCADE EXCHANGE AREA MAP



Issued: May 18, 2020 Issued By Effective: May 28, 2020

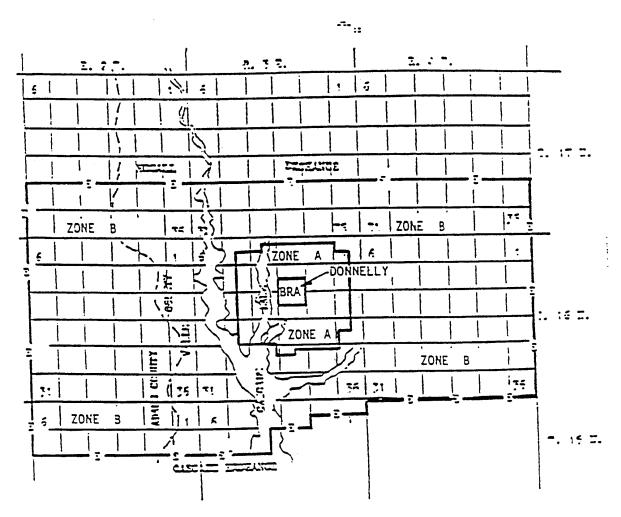
### SCHEDULE NO. AB DONNELLY BASE RATE AREA MAP



R.3E T.16N

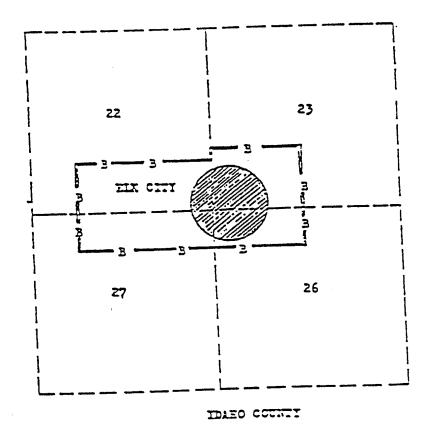
2IN = IMI

### SCHEDULE NO. AB DONNELLY EXCHANGE AREA MAP



SCHIE: I im. - 3 miles

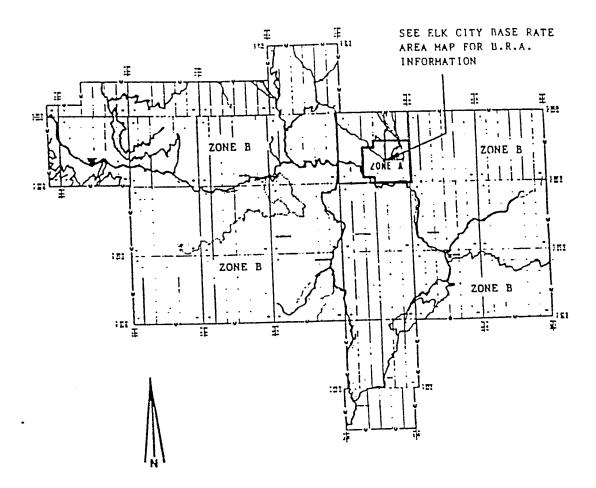
### SCHEDULE NO. AB ELK CITY BASE RATE AREA MAP



SCALE: 2 inches = 1 =ile

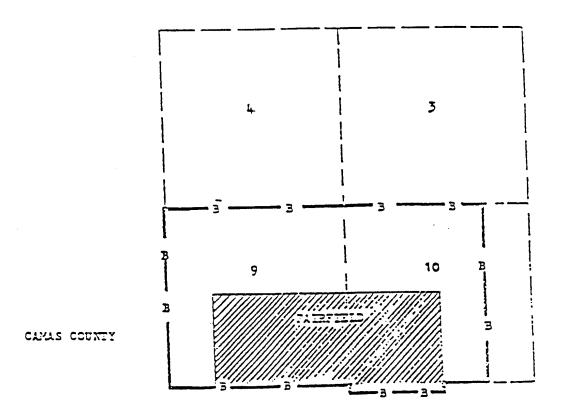
T. 29 N., R. 8 E.

### SCHEDULE NO. AB ELK CITY EXCHANGE AREA MAP



SCALE I"= 8 MILES

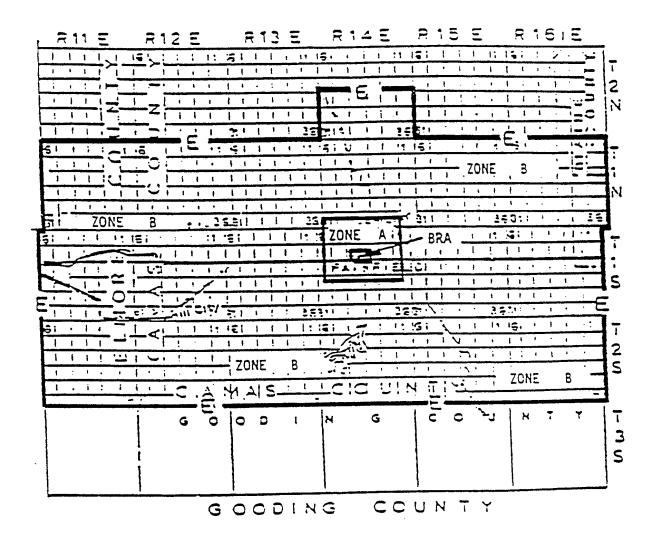
### SCHEDULE NO. AB FAIRFIELD BASE RATE AREA MAP



T. 1 S., R. 14 E.

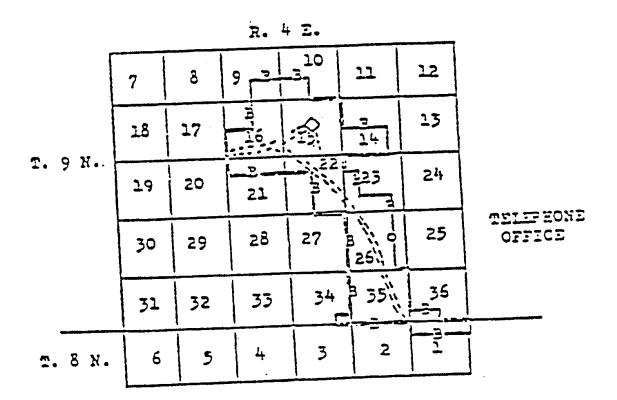
Effective: May 28, 2020

### SCHEDULE NO. AB FAIRFIELD EXCHANGE AREA MAP



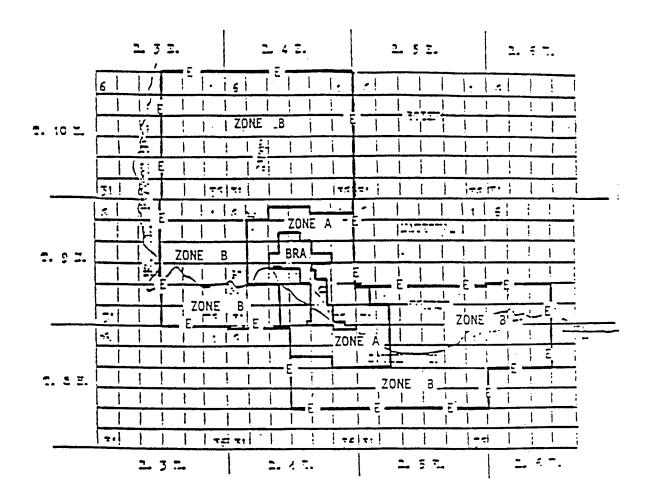
1 in=8 mi

### SCHEDULE NO. AB GARDEN VALLEY BASE RATE AREA MAP



SCAIE: 1/2" = 1 MIII

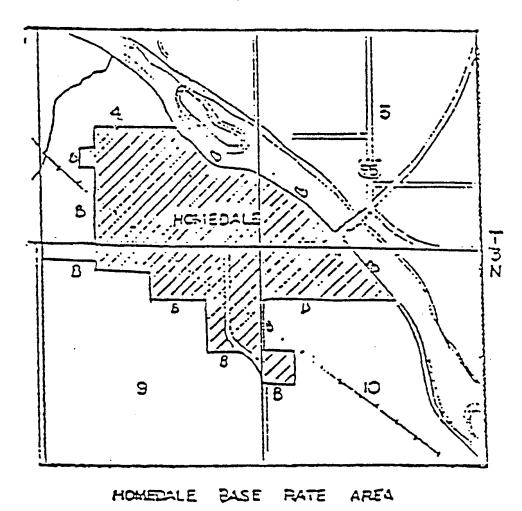
### SCHEDULE NO. AB GARDEN VALLEY EXCHANGE AREA MAP



SCALE: 1/4" - 1 = 11 = 11 =

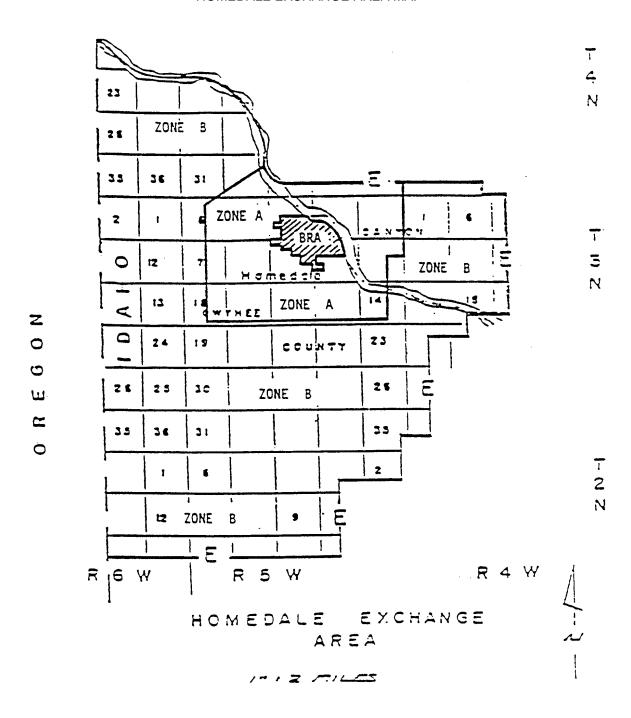
### SCHEDULE NO. AB HOMEDALE BASE RATE AREA MAP

R.5.W.



-Scale - 2 inches = 1 mile

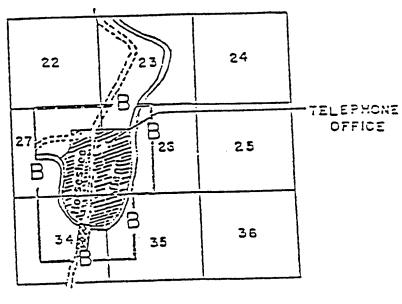
#### SCHEDULE NO. AB HOMEDALE EXCHANGE AREA MAP



Issued: May 18, 2020

#### SCHEDULE NO. AB HORSESHOE BASE RATE AREA MAP

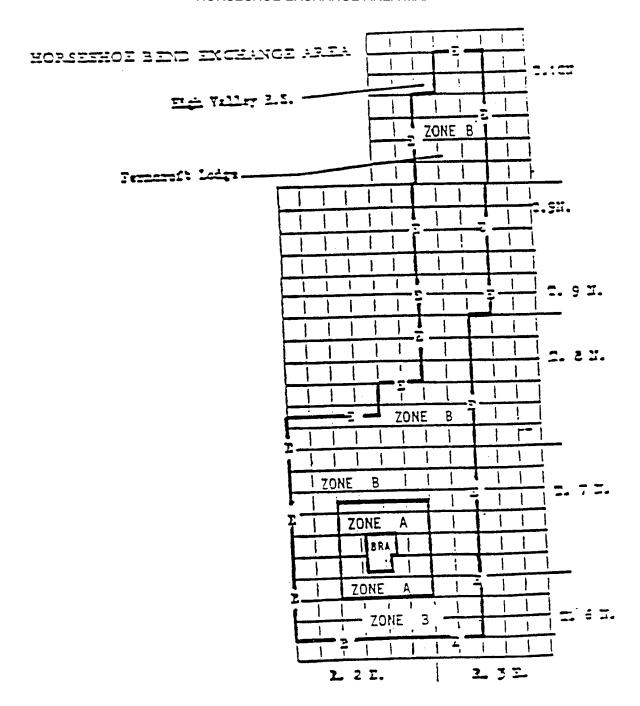
### HORSESHOE BEND BASE RATE AREA



T. 7 N., R. 2 E.

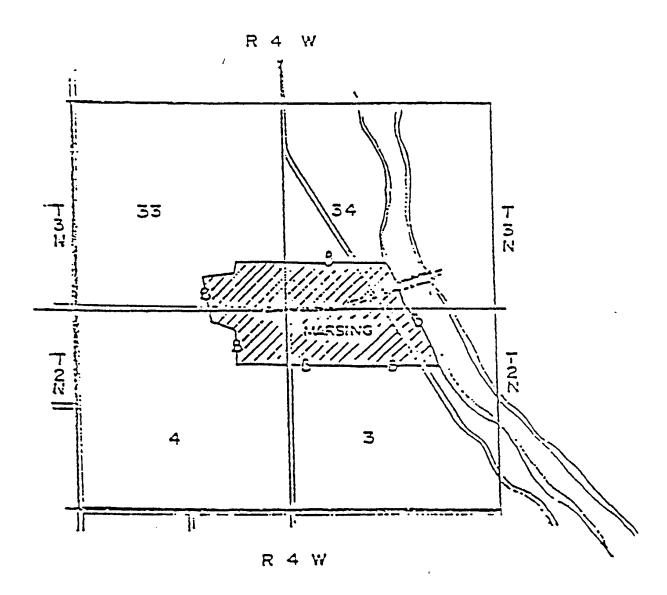
Scale I"= | Mile

#### SCHEDULE NO. AB HORSESHOE EXCHANGE AREA MAP



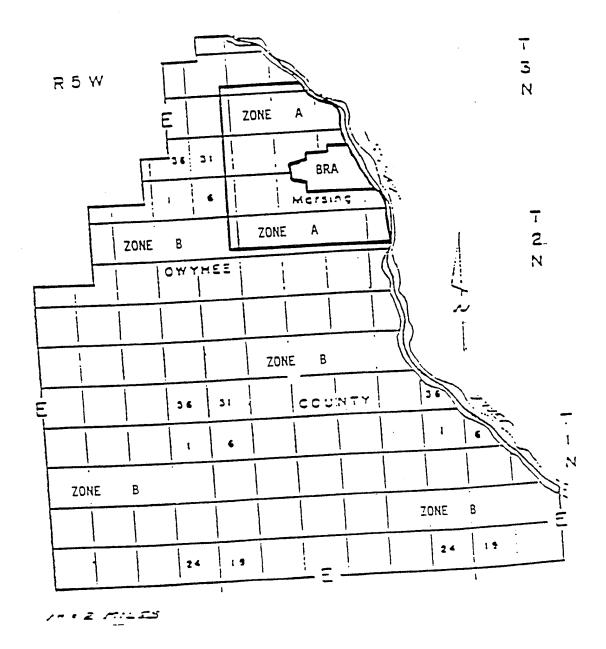
SCUTT: &" = 1 MILE

# SCHEDULE NO. AB MARSING BASE RATE AREA MAP

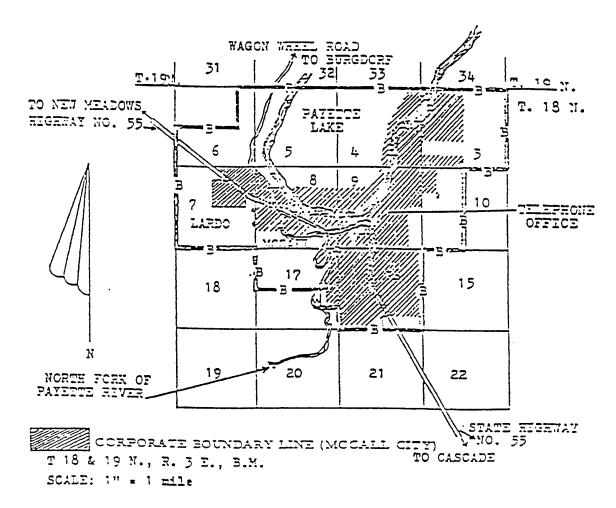


-Scale- 2 inches = 1 mile

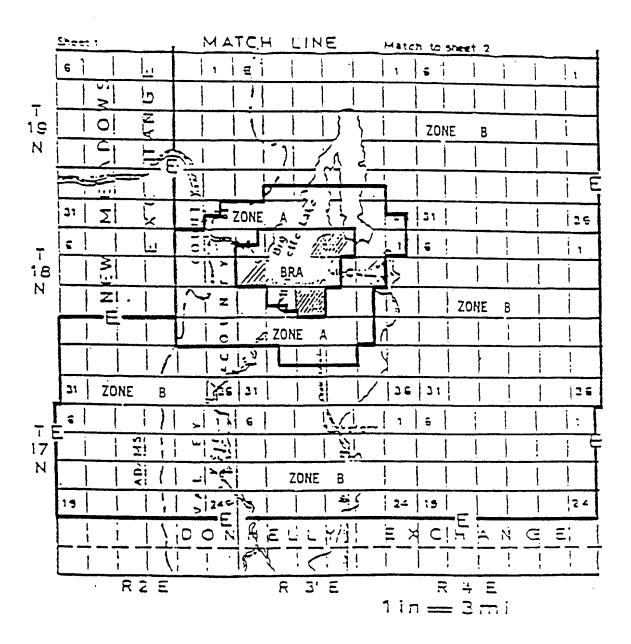
# SCHEDULE NO. AB MARSING EXCHANGE AREA MAP



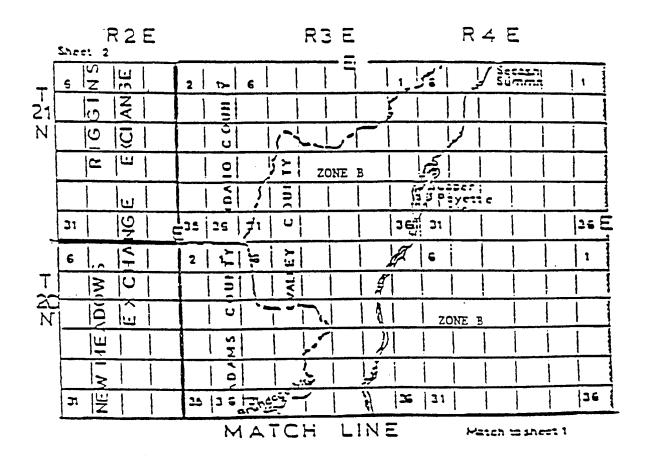
### SCHEDULE NO. AB McCALL BASE RATE AREA MAP



### SCHEDULE NO. AB McCALL EXCHANGE AREA MAP

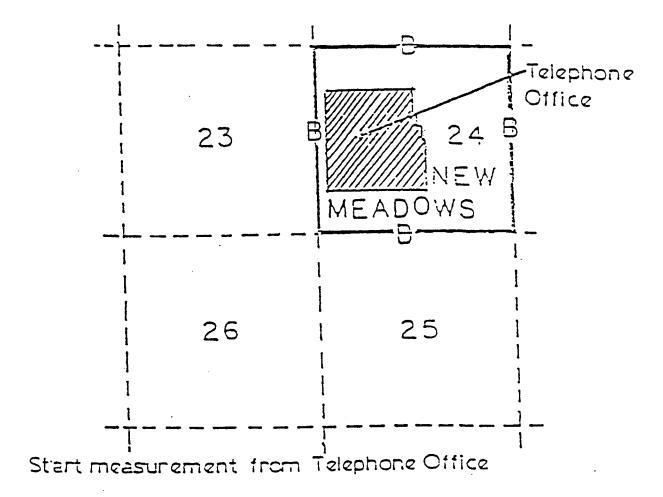


# SCHEDULE NO. AB McCALL EXCHANGE AREA MAP (continued)



J in=3mi

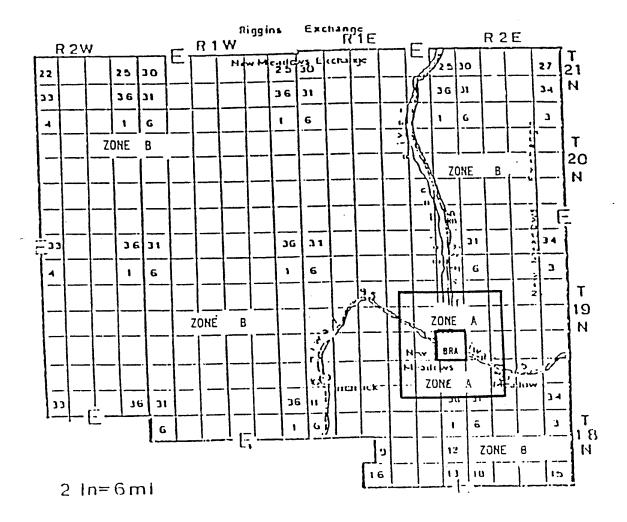
### SCHEDULE NO. AB NEW MEADOWS BASE RATE AREA MAP



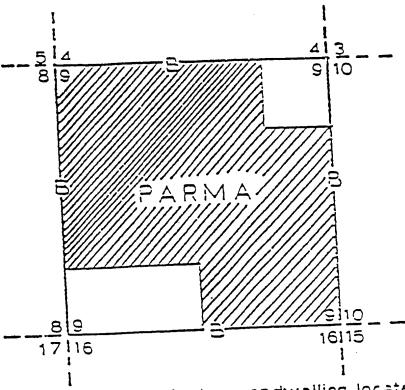
T. 19N R.1E

2IN = IMI

### SCHEDULE NO. AB NEW MEADOWS EXCHANGE AREA MAP



#### SCHEDULE NO. AB PARMA BASE RATE AREA MAP

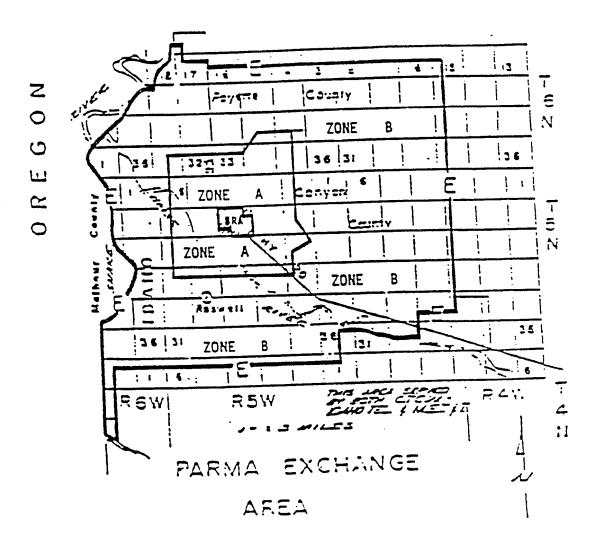


All of section 9 and any business or dwelling located within 200 ft. adjacent to the city limits. Shaded section indicates city limits.

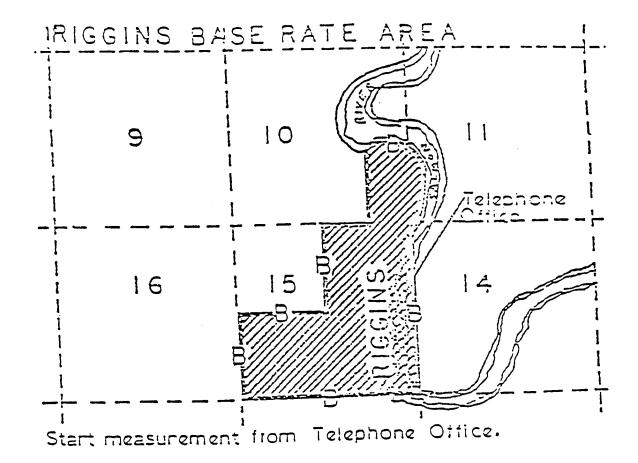
T.5 N. R.5 W.

3in = 1mi

### SCHEDULE NO. AB PARMA EXCHANGE AREA MAP



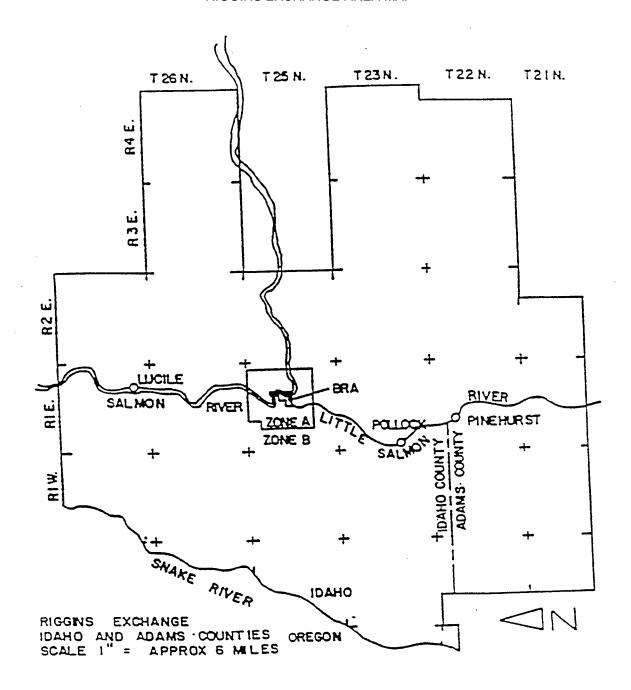
### SCHEDULE NO. AB RIGGINS BASE RATE AREA MAP



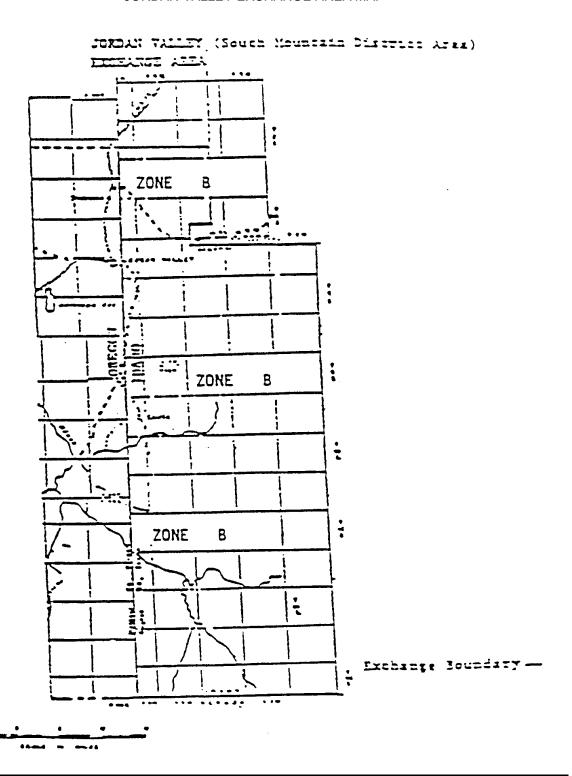
T. 24N R.IE

2 | N = | M |

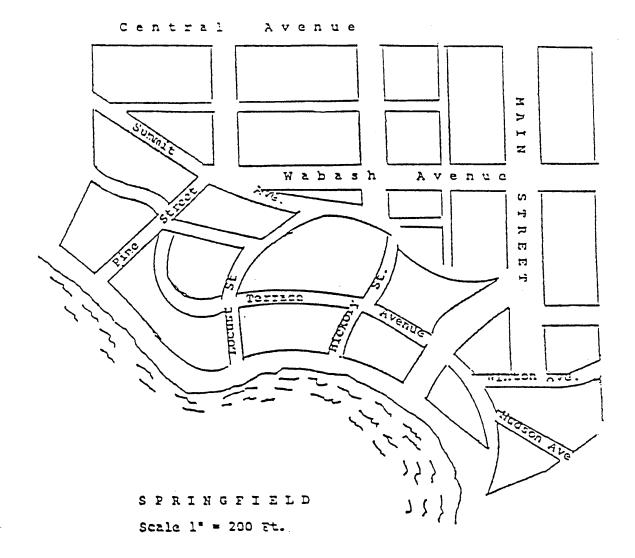
### SCHEDULE NO. AB RIGGINS EXCHANGE AREA MAP



### SCHEDULE NO. AB JORDAN VALLEY EXCHANGE AREA MAP

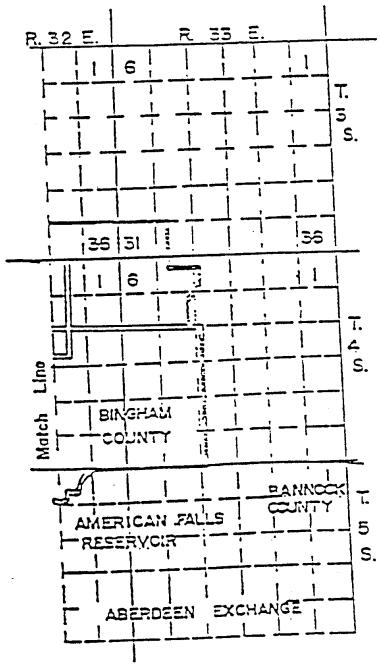


#### SCHEDULE NO. AB SPRINGFIELD BASE RATE AREA MAP



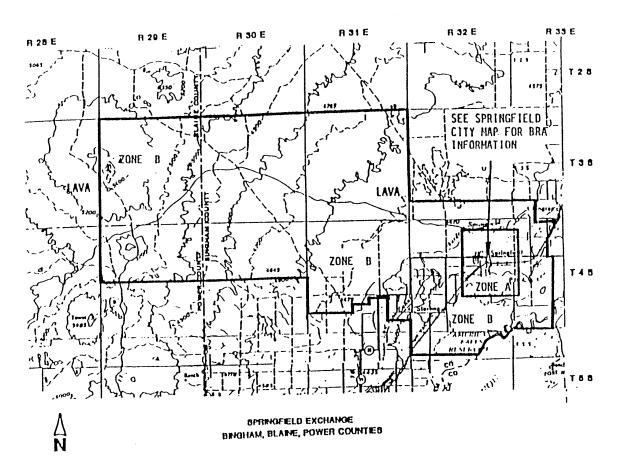
The Springfield Dochange Base Rate Area shall include all property within the limits of the Village of Springfield and any dwelling or business establishment with a distance of 200 feet thereto.

### SCHEDULE NO. AB SPRINGFIELD EXCHANGE AREA MAP



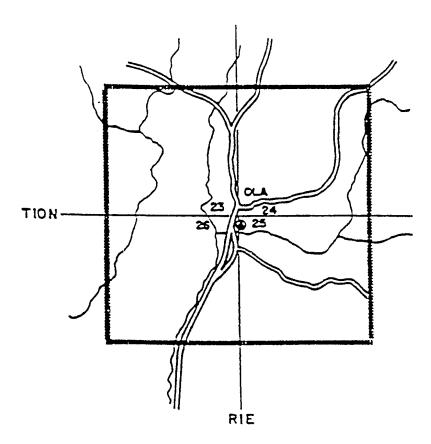
Scale: 3/8" + 1 == 1e

### SCHEDULE NO. AB SPRINGFIELD EXCHANGE AREA MAP (continued)



1" = 4 MLES

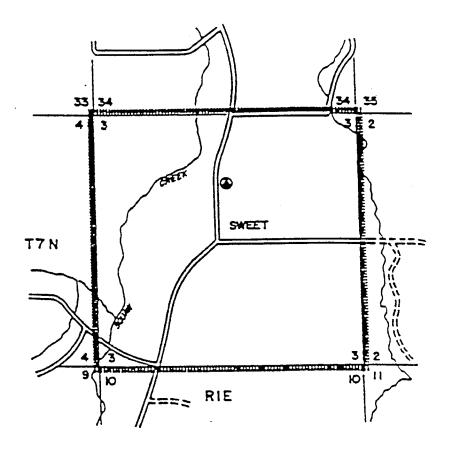
### SCHEDULE NO. AB OLA BASE RATE AREA MAP



Ola Base Rate Area Sweet Exchange Gem County \*CALE: 1"\* 2000"



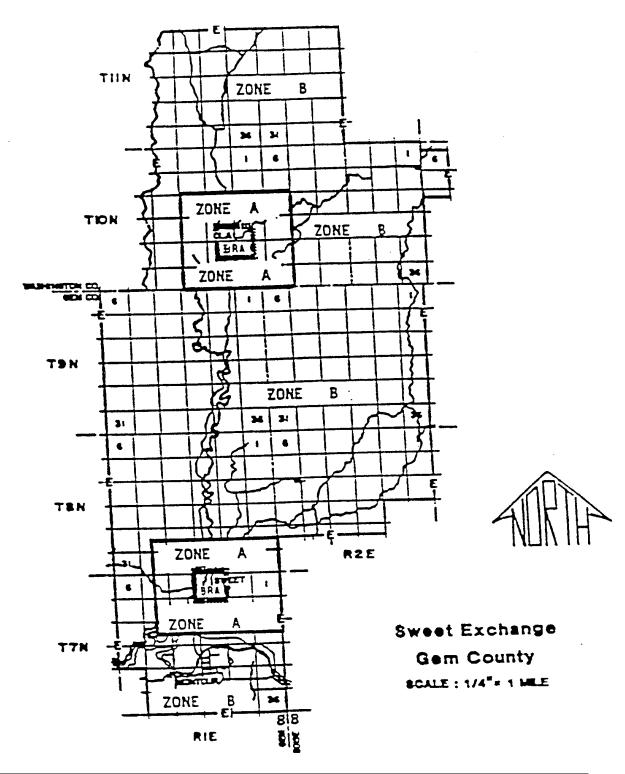
### SCHEDULE NO. AB SWEET BASE RATE AREA MAP



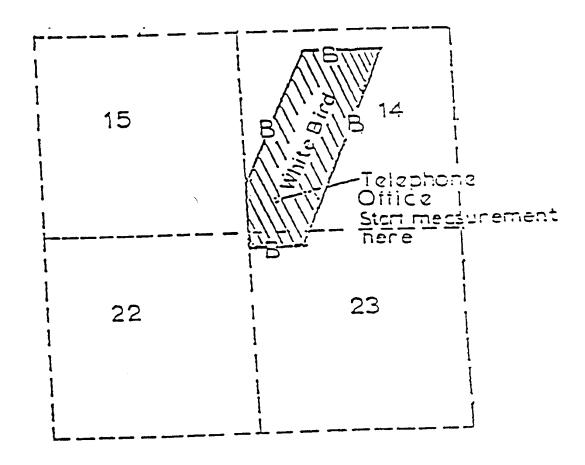
Sweet Base Rate Area Sweet Exchange Gem County SCALE:1"x 2000"



### SCHEDULE NO. AB SWEET EXCHANGE AREA MAP



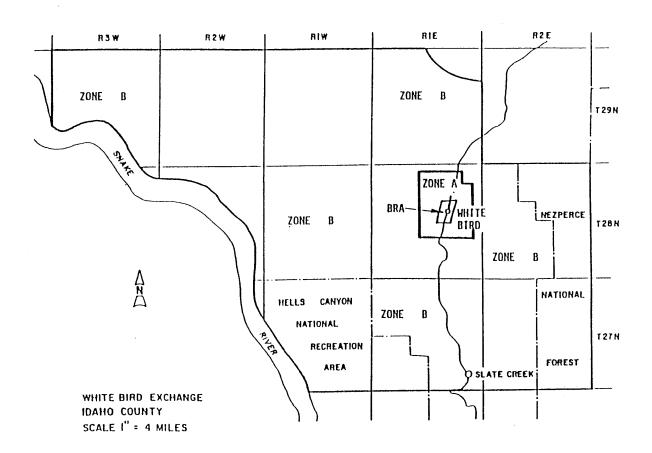
### SCHEDULE NO. AB WHITE BIRD BASE RATE AREA MAP



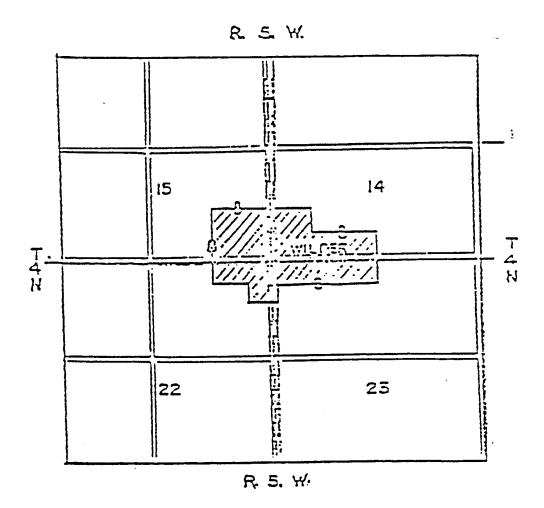
T 28 N R1E

2 in = 1 mi

# SCHEDULE NO. AB WHITE BIRD EXCHANGE AREA MAP



# SCHEDULE NO. AB WILDER BASE RATE AREA MAP



-Scale - 2 inches = 1 mile

Issued: May 18, 2020

# SCHEDULE NO. AB WILDER EXCHANGE AREA MAP

7 5 7

